Atkinson Lake [Unnamed Feature]

Recommended Name of Feature: Atkinson Lake

Current Name of Feature: Unnamed Feature (WBIC is not currently a feature in 24k Hydro)

Unnamed Feature (WBIC)	USGS - Geographic Names Information System (GNIS)
Unnamed Feature (WBIC)	WDNR – Register of Waterbodies
Unnamed Feature (WBIC)	WDNR - 24k Hydrology
Atkinson Lake	County GIS
Unnamed Feature	Google Maps
Unnamed Feature (WBIC)	USGS Topography
Atkinson Lake	Local Names

Location & Description:

This feature is located west of Deerfield Ln W and Deerfield Ct in Suamico, located within Brown County. Coordinates (44.60326448856903, -88.05360173422466). This feature currently does not appear on the 24K Hydrolayer. Attached is a screen shot showing that this feature is absent but is shown in Brown County Map as Atkinson Lake. There is a google map screenshot confirming the location of the feature. This feature is 13.82 acres.

Proponent: William M. Atkinson- 920-434-8007, William.arkinson26@outlook.com

Summary: "Thomas G. Atkinson created the lake. He was a WWII veteran. He served as alderman supervisor for Brown County and the City of Green Bay and served as Mayor for the City of Green Bay." Additional information was taken from the Brown County maps, "Letter from Judge Atkinson dated 1/21/2022 requested this be named LAKE ATKINSON with RILEY ISLAND"

Local Opinion:

Brown County- Approved Town of Suamico-

Decision:

Atkinson Lake [Unnamed Feature]

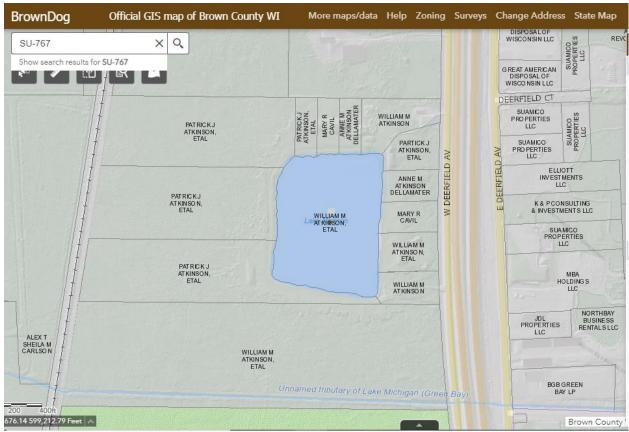


Figure 1. GIS map from Brown County's Website showing where the feature is located.

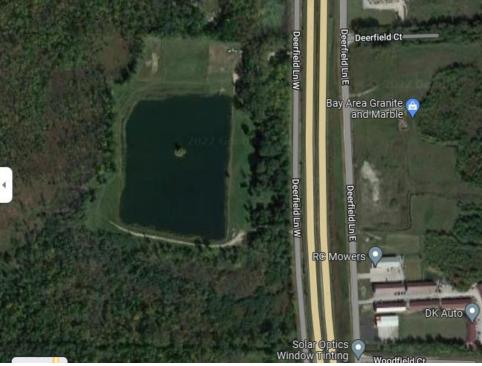


Figure 2. Google image confirming the location of the lake

Atkinson Lake [Unnamed Feature]

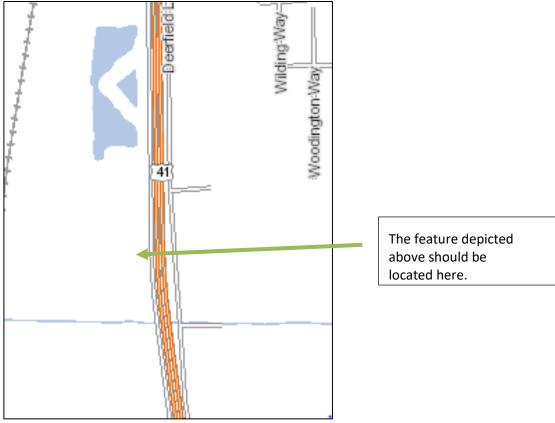


Figure 3. This is from 24k Hydro showing that the feature is not present.